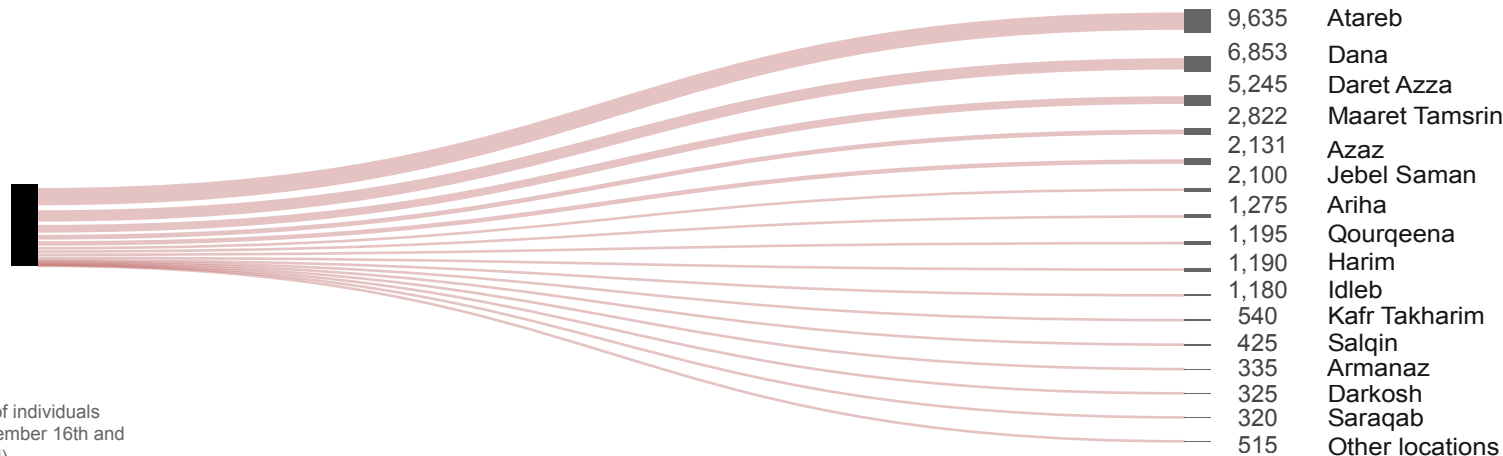


Syrian Arab Republic (Northern Governorates): Arrivals from East Aleppo as of Dec 26, 2016 (10:00 AM)

For humanitarian use only.

East Aleppo

36,086*



* Estimated number of individuals arrived between December 16th and 26th, 2016 (10:00 AM).

Number of cars left EAC*


282 buses

174 other private cars

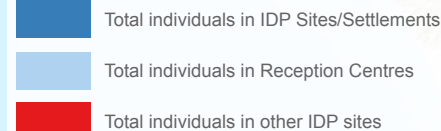
* Estimated number of cars left between December 16th and 22nd, 2016 (16:00 PM).

Legend

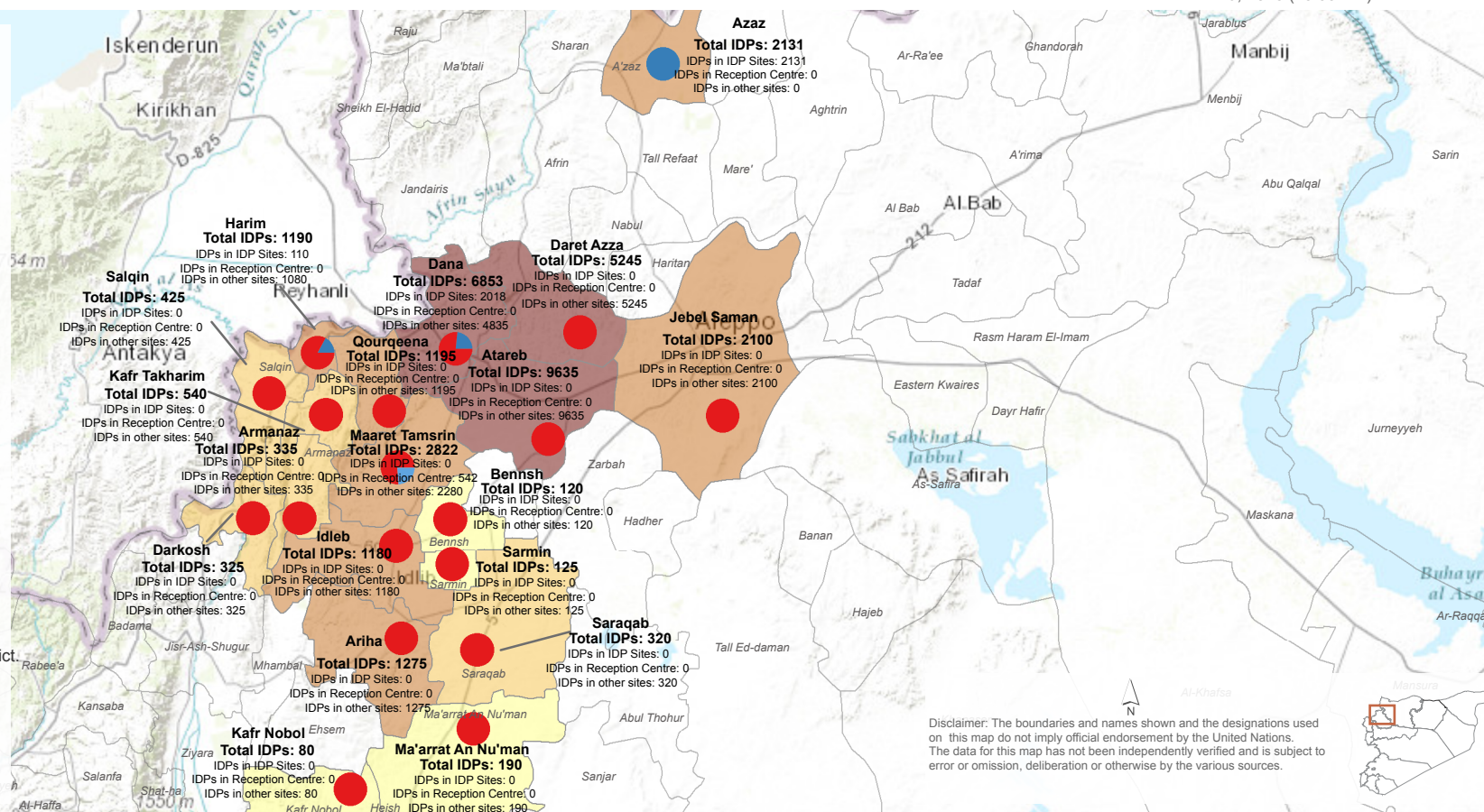
Heatmap: Total individuals by sub-district of destination



Pie chart: Distribution of IDPs by type of site



This map illustrates the displacement of populations from East Aleppo city between December 16th and 26th (10:00 AM), 2016. The heatmap highlights the number of new displacements from Aleppo by sub-district. The pie charts display the distribution of IDPs from Aleppo in each sub-district by type of site. This data was provided by CCCM Cluster member organizations. This data is for humanitarian use only.



Disclaimer: The boundaries and names shown and the designations used on this map do not imply official endorsement by the United Nations. The data for this map has not been independently verified and is subject to error or omission, deliberation or otherwise by the various sources.